

LOCATION PLAN


## ACU Strathfield Campus Carpark - DA

## Prepared for Australian Catholic University

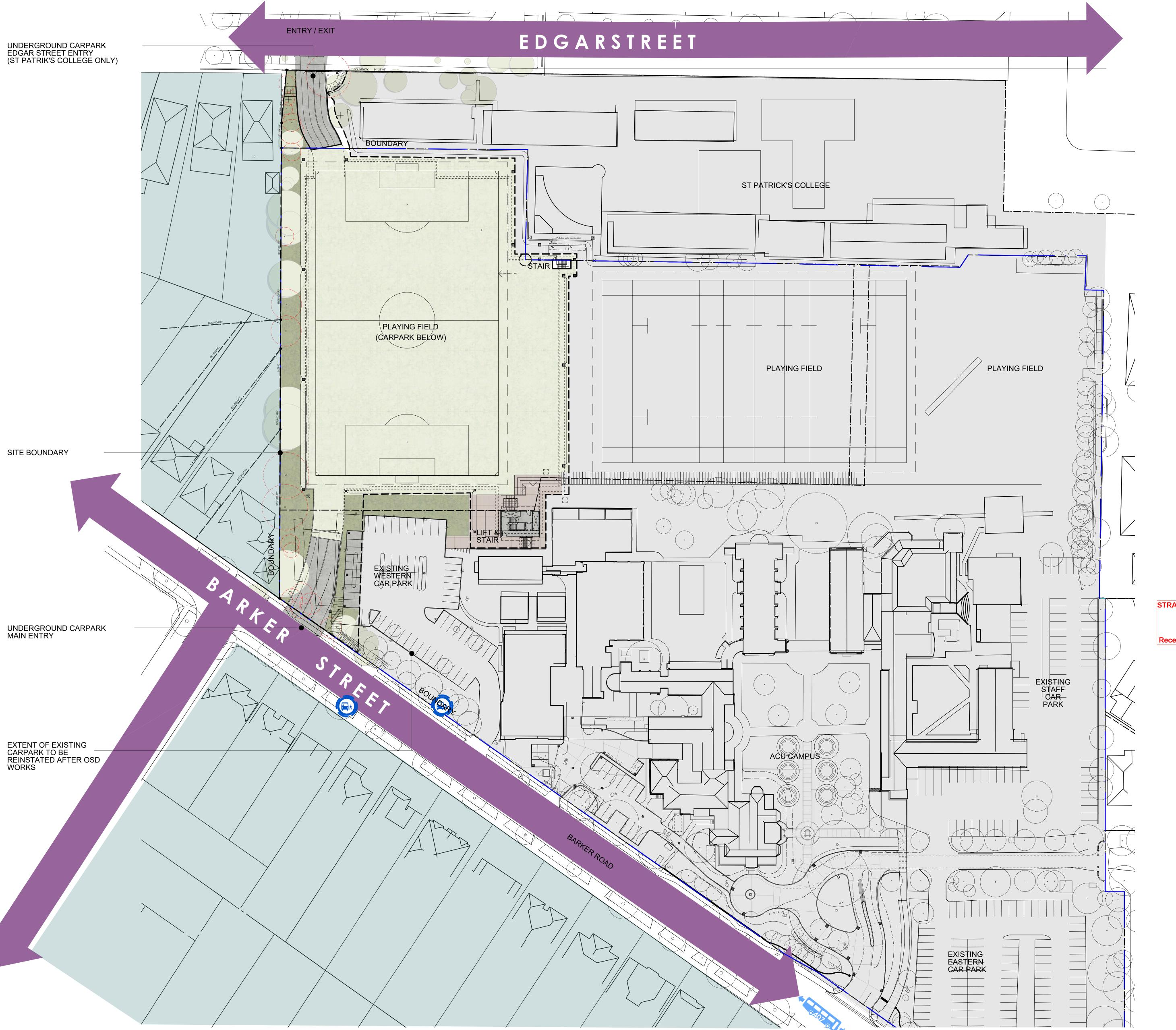
## ARCHITECTURAL DRAWINGS

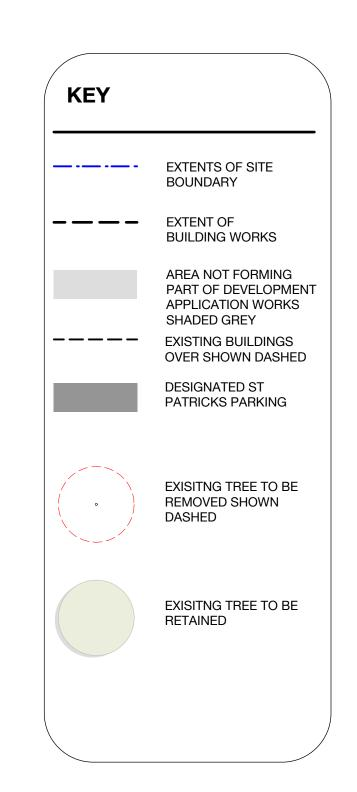
- COVER SHEET, NOTES, LOCATION PLAN & LEGEND SITE PLAN / SITE ANALYSIS PLAN
- DEMOLITION&EXCAVATION PLAN-REFERENCES PLAN
- CARPARK LEVEL 1 PLAN
- CARPARK LEVEL 1 PLAN
- CARPARK LEVEL 2 PLAN
- CARPARK LEVEL 2 PLAN
- TYPICAL SECTIONS SHEET 1 TYPICAL SECTIONS SHEET 2
- TYPICAL SECTIONS SHEET 3
- SOUTH STAIRS DETAIL 1
- SOUTH STAIR ELEVATION & DETAIL 2
- CARPARK ENTRY BARKER ST ENTRY LEVEL 1&2
- A61 CARPARK ENTRY EDGAR ST ENTRY LEVEL 1&2 BAKER & EDGAR ST RAMP SECTIONS
- **FINISHES**

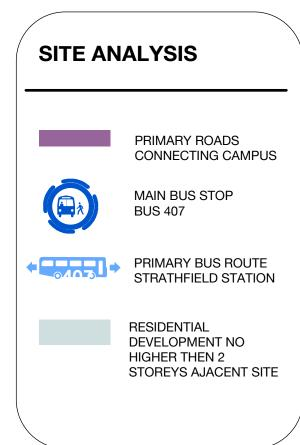






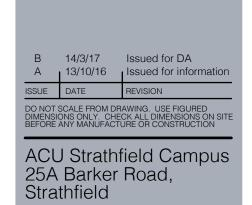






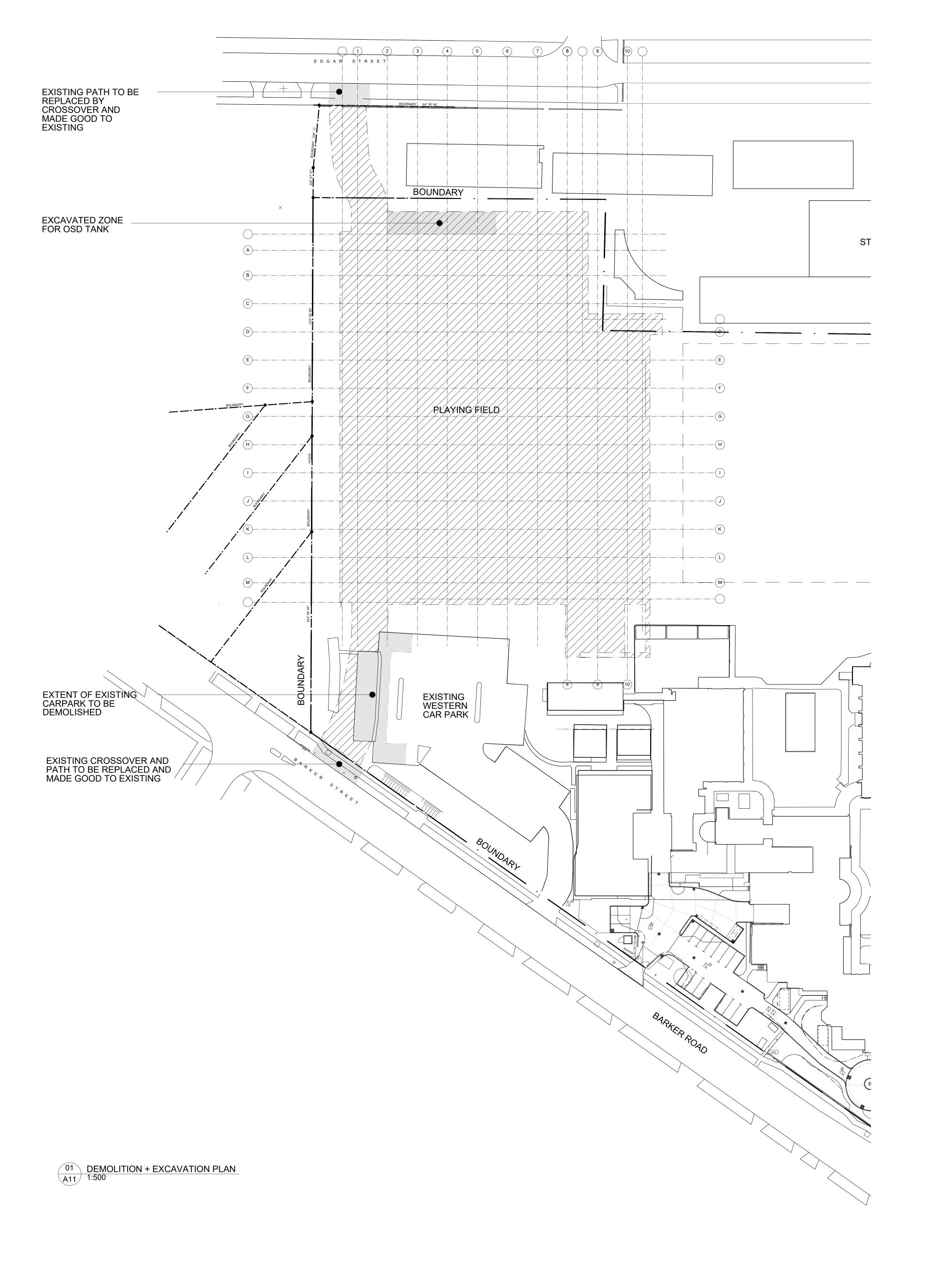
STRATHFIELD COUNCIL
RECEIVED

DA2017/088
Received 15 JUNE 2017










KEY

EXCAVATION AREA SHOWN HATCHED

AREA TO BE DEMOLISHED SHOWN GREY



STRATHFIELD COUNCIL RECEIVED

DA2017/088 Received 15 JUNE 2017

B 17/3/17 ISSUED FOR DA
A 21/11/16 ISSUED FOR DA
ISSUE DATE REVISION

DO NOT SCALE FROM DRAWING LISE FIGURED

ACU Strathfield Campus 25A Barker Road, Strathfield



Demolition & Excavation Plan

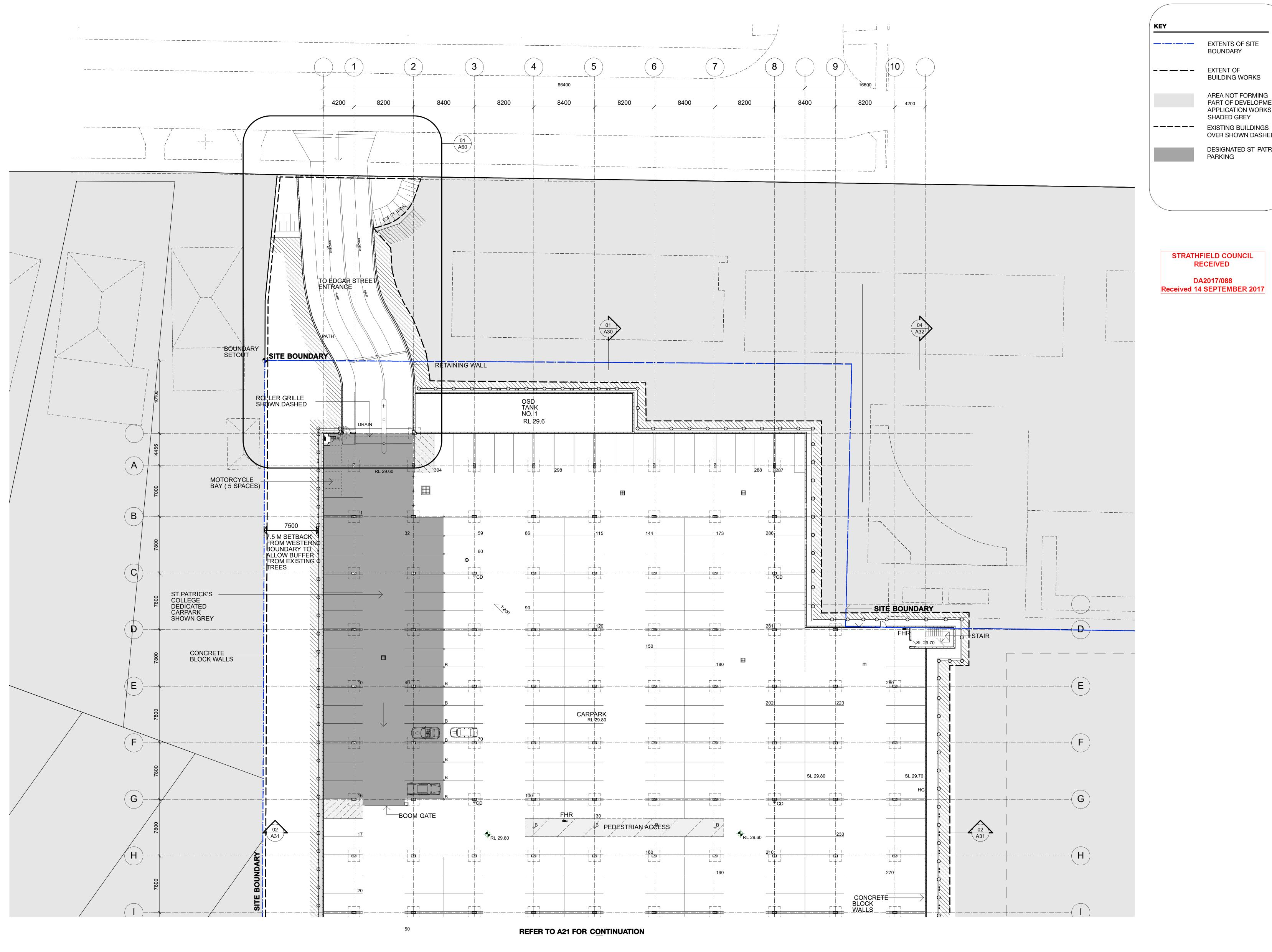
Project # 21524 print date 3 Feb 2016 scale 1:500 @ B1 Other

drawn MCT checked: LM



first floor
4-14 foster st, surry hills nsw 2010
t: 02 8231 7100
www.brewsterhjorth.com.au

nominated architects
ian brewster reg 5561
larry melocco reg 5481
andrew hjorth reg 5413



EXTENTS OF SITE BOUNDARY

STRATHFIELD COUNCIL RECEIVED DA2017/088 Received 14 SEPTEMBER 2017

EXTENT OF

**BUILDING WORKS** 

AREA NOT FORMING

SHADED GREY

PARKING

PART OF DEVELOPMENT APPLICATION WORKS

OVER SHOWN DASHED

DESIGNATED ST PATRICKS

C 14/09/17 DEVELOPMENT APPLICATION B 18/11/16 ISSUED FOR DA A 12/10/16 ISSUED FOR INFORMATION

ACU Strathfield Campus



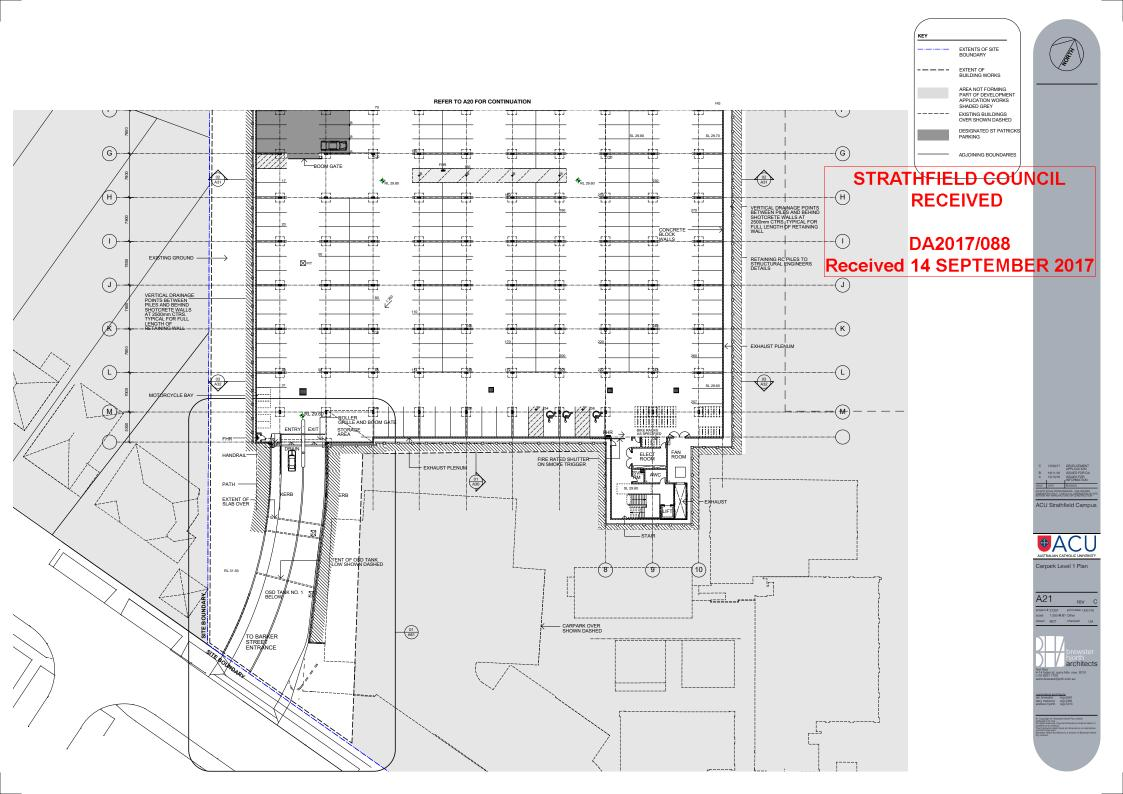
Carpark Level 1 Plan

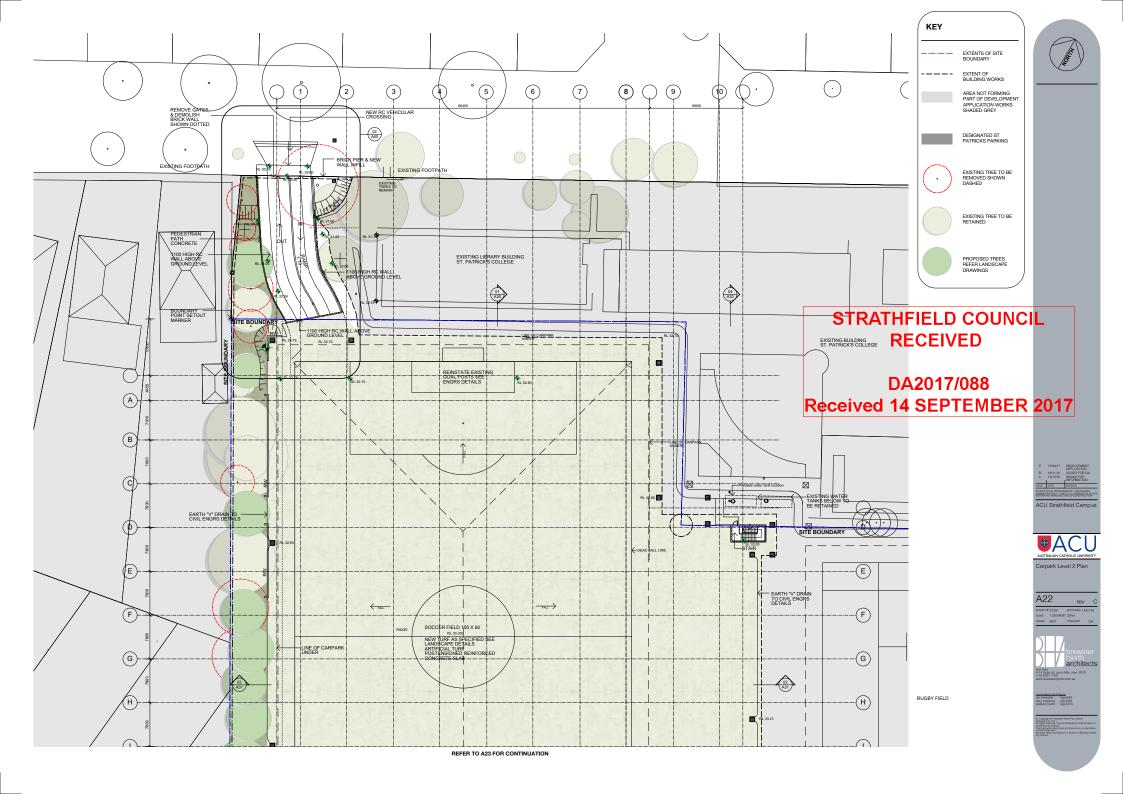
project # 21207 print date 12/01/16 scale 1:200 @ B1 Other

drawn MCT checked: LM


first floor 4-14 foster st, surry hills nsw 2010 t: 02 8231 7100 www:brewsterhjorth.com.au

nominated architects
ian brewster reg 5561
larry melocco reg 5481
andrew hjorth reg 5413










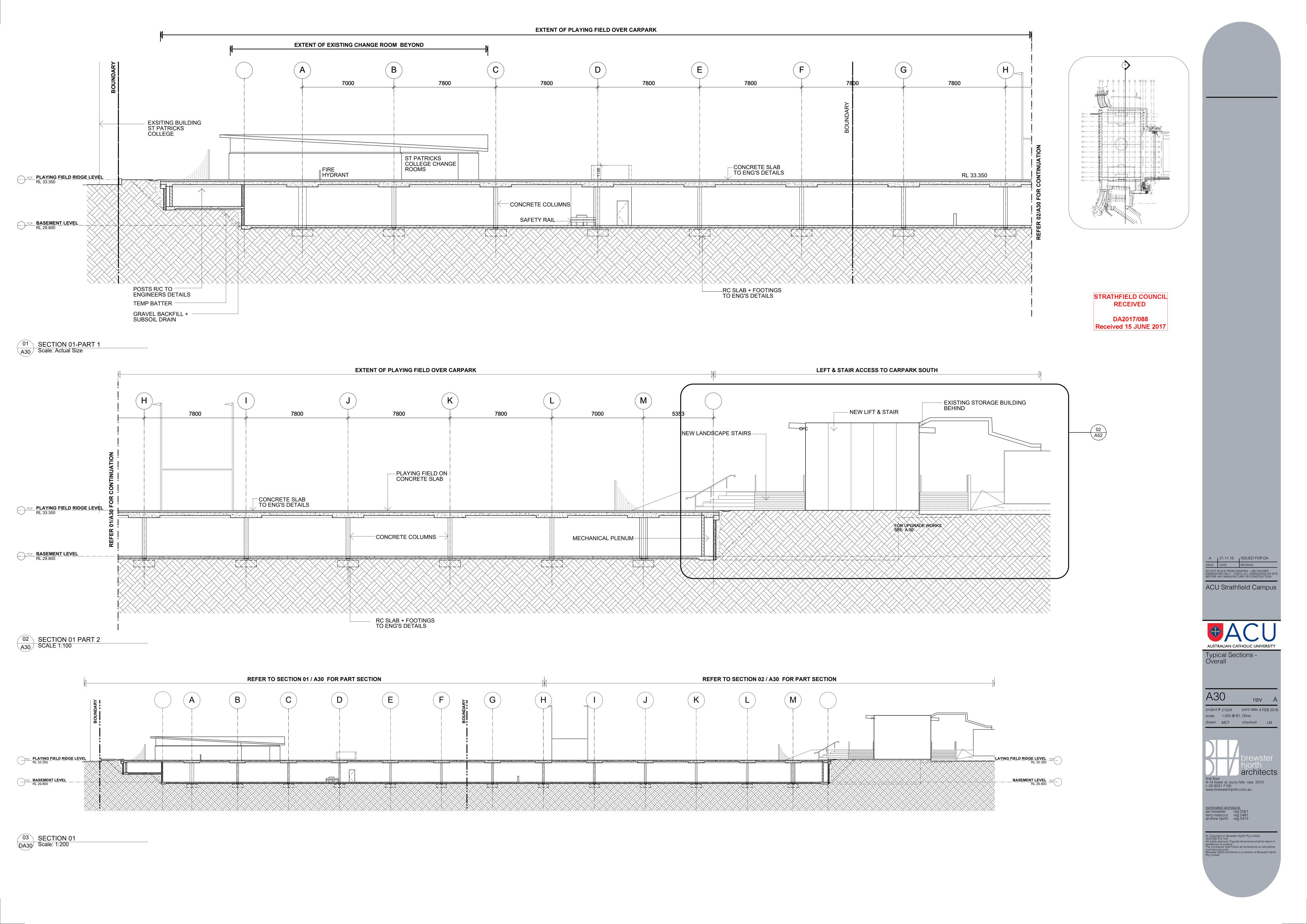
STRATHFIELD COUNCIL RECEIVED DA2017/088

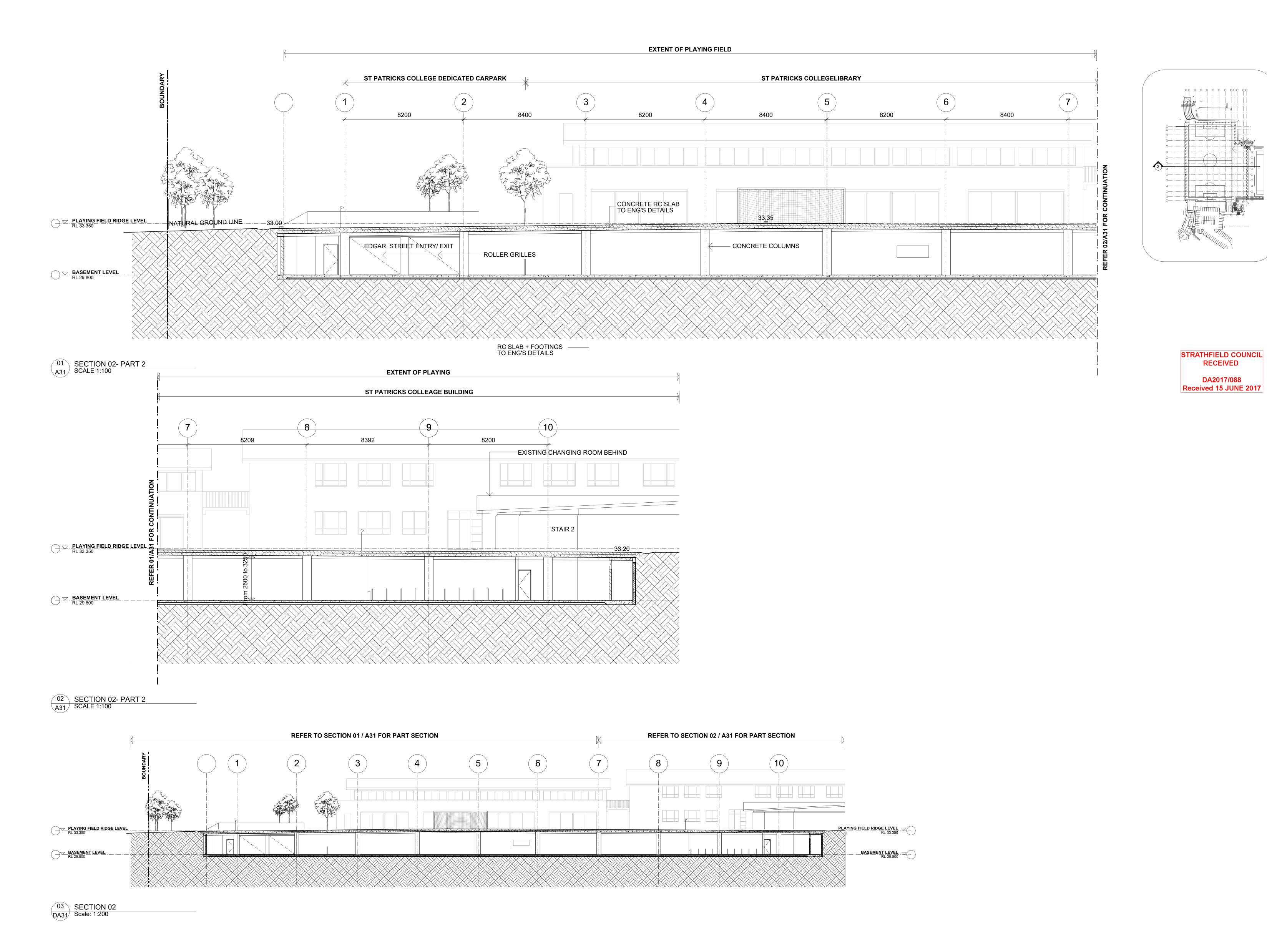


ACU Strathfield Campus









GENERAL NOTES:

REFER TO STRUCTURAL ENGINEER'S DRAWINGS FOR DETAILS OF FOOTINGS, SLABS, STAIR AND RAMP DETAILS, AND ALL OTHER STRUCTURAL DETAILS.

REFER TO CIVIL ENGINEER'S DRAWINGS AND LANDSCAPE DRAWINGS, FOR ROADWORKS, FINISHES, SETOUTS AND ROAD DETAILS, PAVED AREAS AND FINISHED EXTERNAL LEVELS.

REFER TO LANDSCAPE
ARCHITECT'S DRAWINGS FOR
ALL LANDSCAPE WORKS,
SETOUT OF FOOTPATHS,
PAVED AREAS, FINISHED
PAVING LEVELS AND TREES.

REFER TO CIVIL ENGINEER'S
DRAWINGS AND LANDSCAPE
ARCHITECT DRAWINGS FOR
DETAILS AND SURFACE
FINISH OF BITUMEN AND
CONCRETE PAVED
ROADWORKS.

REFER TO LANDSCAPE ARCHITECT'S DRAWINGS AND SPECIFICATION FOR DETAILS OF PROTECTION TO EXISTING TREES TO BE RETAINED.

REFER TO HYDRAULIC ENGINEER'S DRAWINGSAND SPECIFICATION FOR ALL HYDRAULIC DETAILS.

REFER TO CIVIL AND
HYDRAULIC ENGINEER'S
DRAWINGS FOR ALL
STORMWATER AND
DRAINAGE DETAILS.

8. REFER TO ELECTRICAL ENGINEER'S DRAWINGS AND SPECIFICATION FOR ALL DETAILS OF EXTERNAL LIGHTING AND POWER.

21/11/16 ISSUED FOR DA

DATE REVISION

T SCALE FROM DRAWING. USE FIGURED SIONS ONLY. CHECK ALL DIMENSIONS ON SITI

ALISTRALIAN CATHOLIC LINIVERSITY

ACU Strathfield Campus

Typical Sections 1

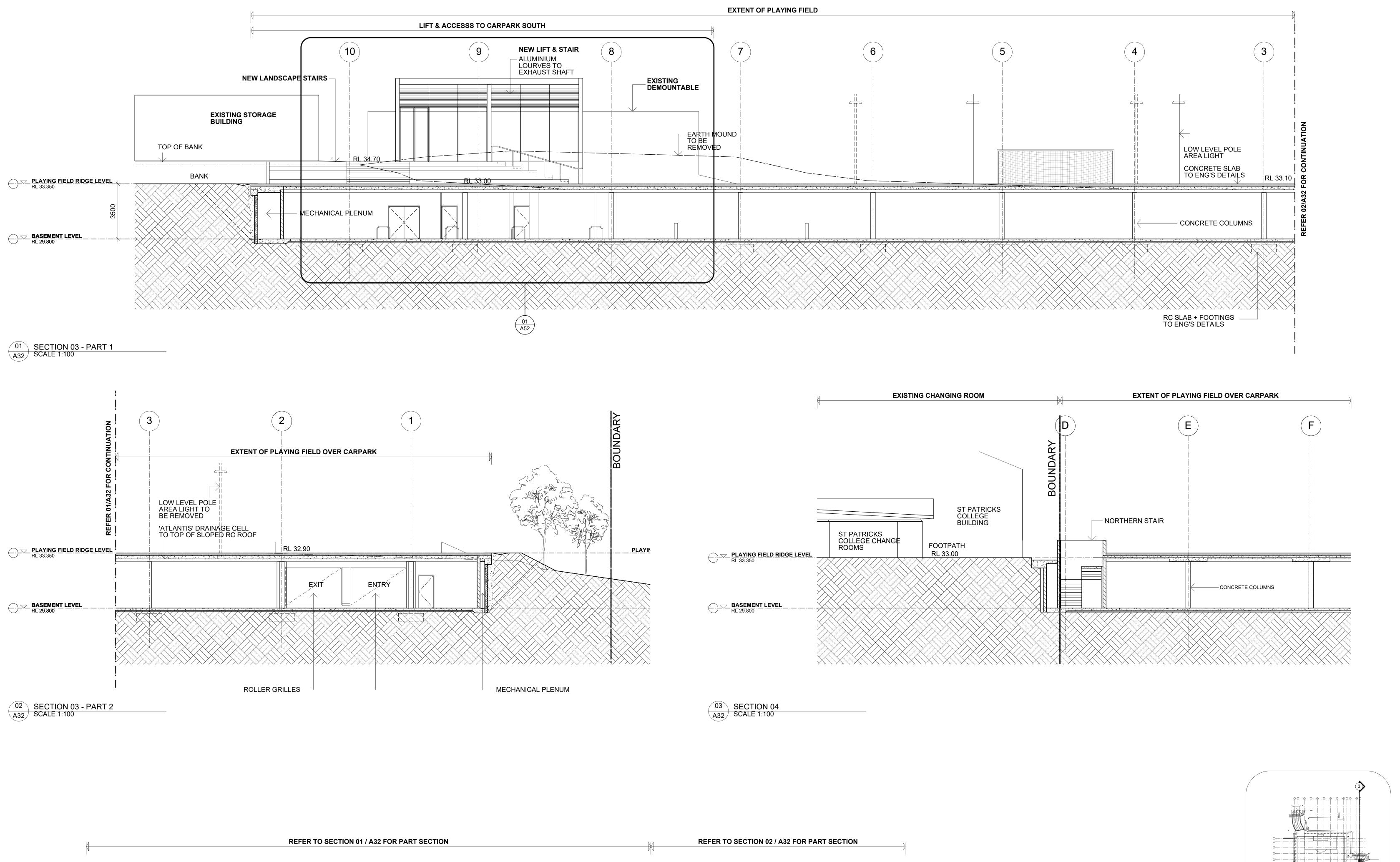
Project # 21524 print date 4 FEB 2016 scale 1:200 @ B1 Other

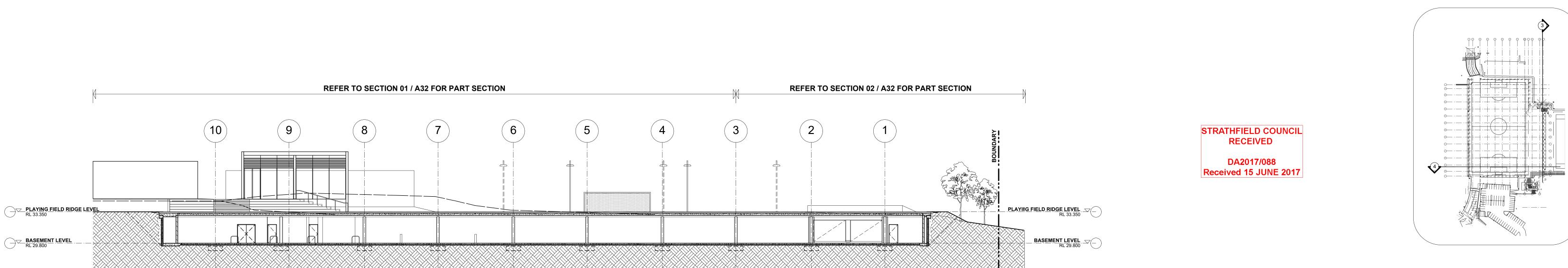
drawn MCT checked: LM

brewster hjorth

first floor 4-14 foster st, surry hills nsw 2010 t: 02 8231 7100 www:brewsterhjorth.com.au

nominated architects
ian brewster reg 5561
larry melocco reg 5481
andrew hjorth reg 5413





04 SECTION 03 DA32 Scale: 1:200 GENERAL NOTES:

REFER TO STRUCTURAL ENGINEER'S DRAWINGS FOR DETAILS OF FOOTINGS, SLABS, STAIR AND RAMP DETAILS, AND ALL OTHER STRUCTURAL DETAILS.

REFER TO CIVIL ENGINEER'S DRAWINGS AND LANDSCAPE DRAWINGS, FOR ROADWORKS, FINISHES, SETOUTS AND ROAD DETAILS, PAVED AREAS AND FINISHED EXTERNAL LEVELS.

REFER TO LANDSCAPE
ARCHITECT'S DRAWINGS FOR
ALL LANDSCAPE WORKS,
SETOUT OF FOOTPATHS,
PAVED AREAS, FINISHED
PAVING LEVELS AND TREES.

4. REFER TO CIVIL ENGINEER'S DRAWINGS AND LANDSCAPE ARCHITECT DRAWINGS FOR DETAILS AND SURFACE FINISH OF BITUMEN AND CONCRETE PAVED ROADWORKS.

5. REFER TO LANDSCAPE
ARCHITECT'S DRAWINGS AND
SPECIFICATION FOR DETAILS
OF PROTECTION TO
EXISTING TREES TO BE
RETAINED.

REFER TO HYDRAULIC ENGINEER'S DRAWINGSAND SPECIFICATION FOR ALL HYDRAULIC DETAILS.

REFER TO CIVIL AND HYDRAULIC ENGINEER'S DRAWINGS FOR ALL STORMWATER AND DRAINAGE DETAILS.

8. REFER TO ELECTRICAL ENGINEER'S DRAWINGS AND SPECIFICATION FOR ALL DETAILS OF EXTERNAL LIGHTING AND POWER.

A 21/11/16 ISSUED FOR DA

ISSUE DATE REVISION

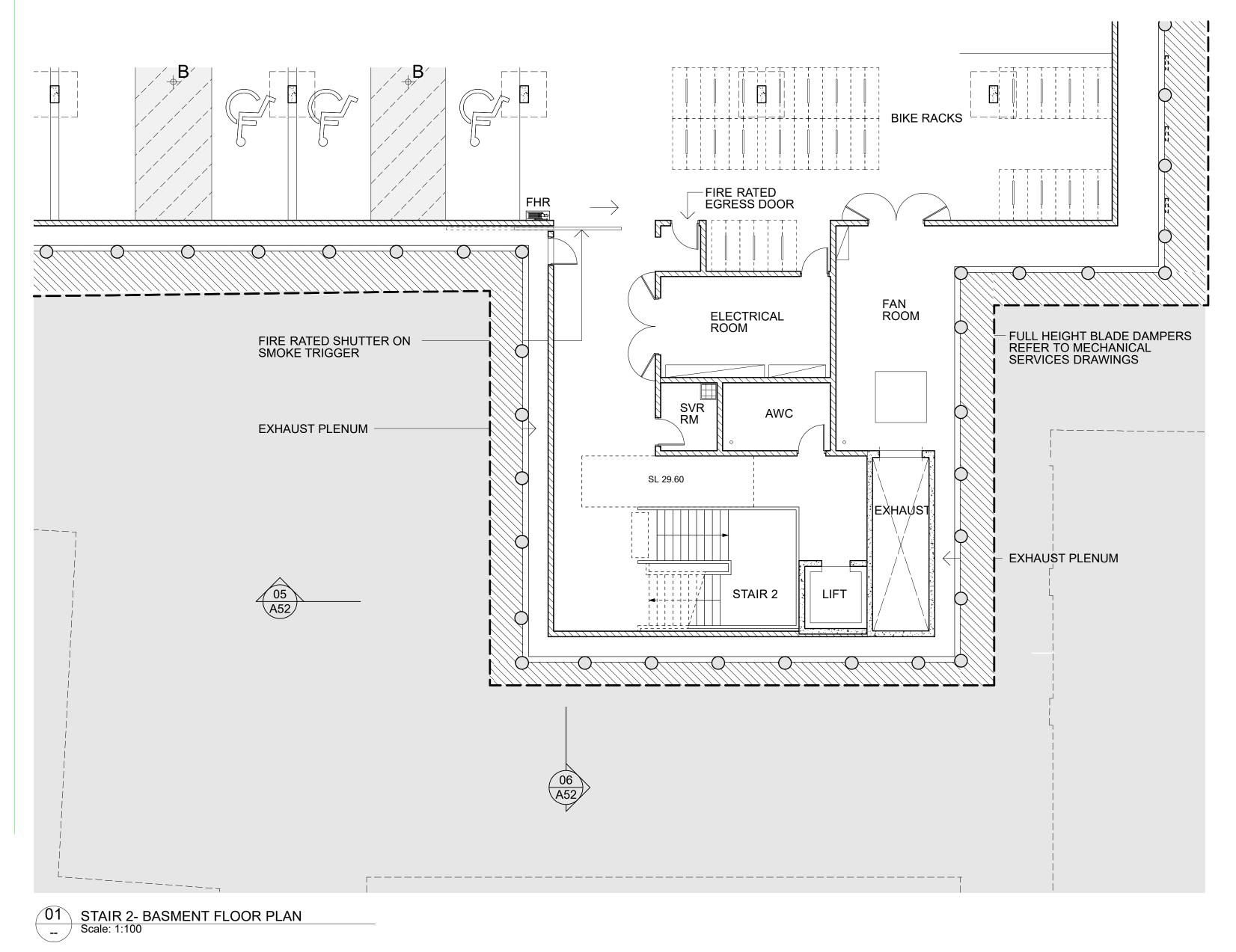
DO NOT SCALE FROM DRAWING. USE FIGURED
DIMENSIONS ONLY. CHECK ALL DIMENSIONS ON SI
BEFORE ANY MANUFACTURE OR CONSTRUCTION

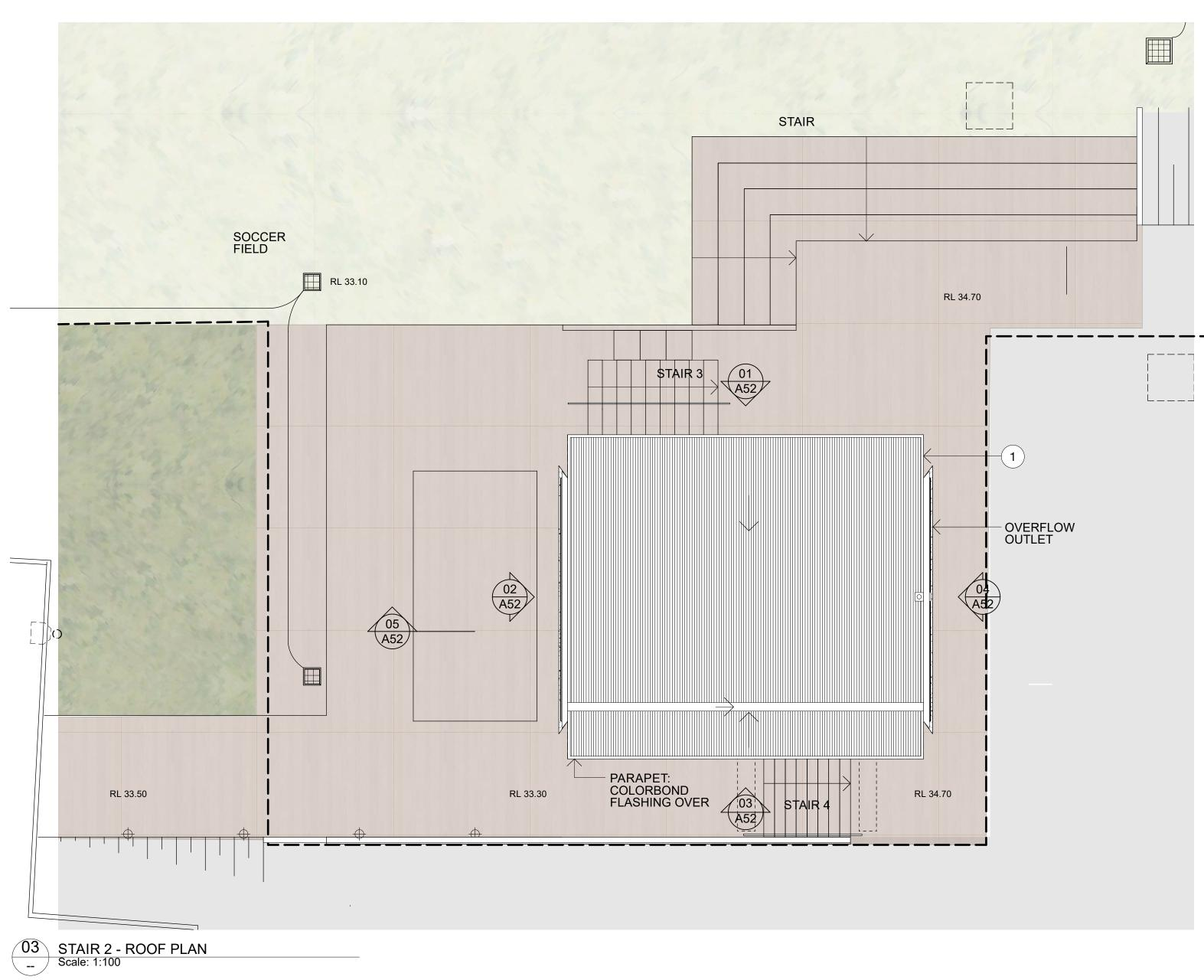
ACU Strathfield Campus

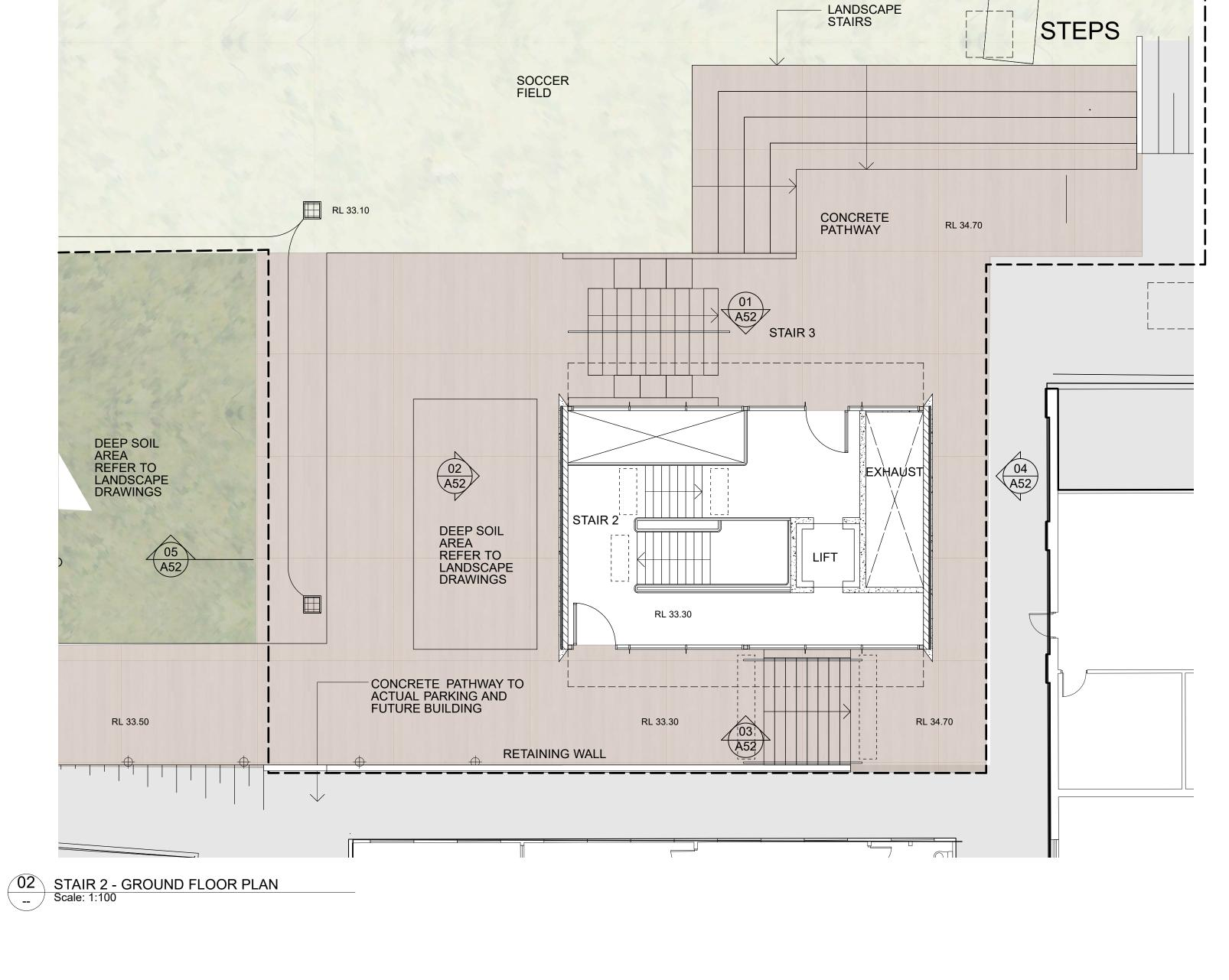


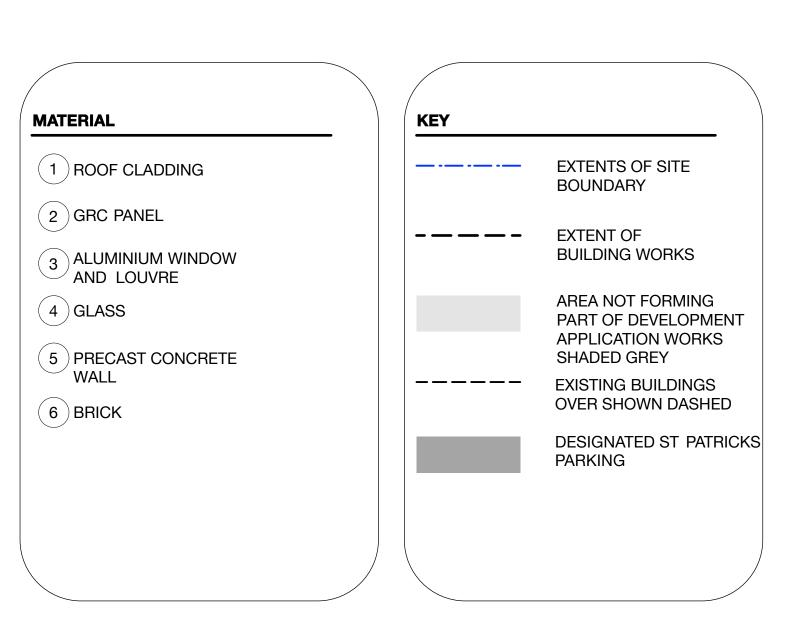


nominated architects
ian brewster reg 5561
larry melocco reg 5481
andrew hjorth reg 5413





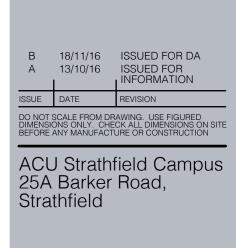




STRATHFIELD COUNCIL

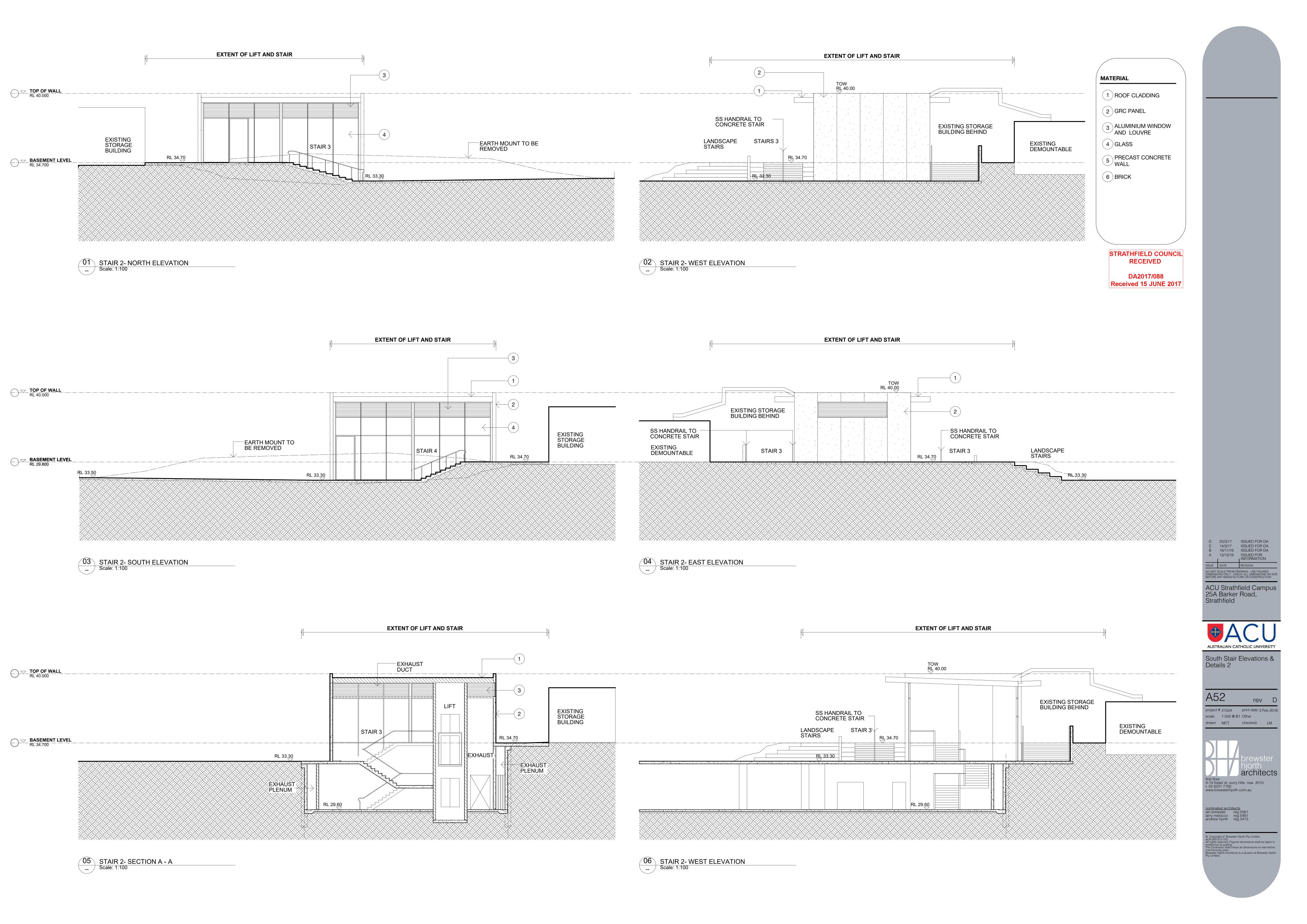
RECEIVED

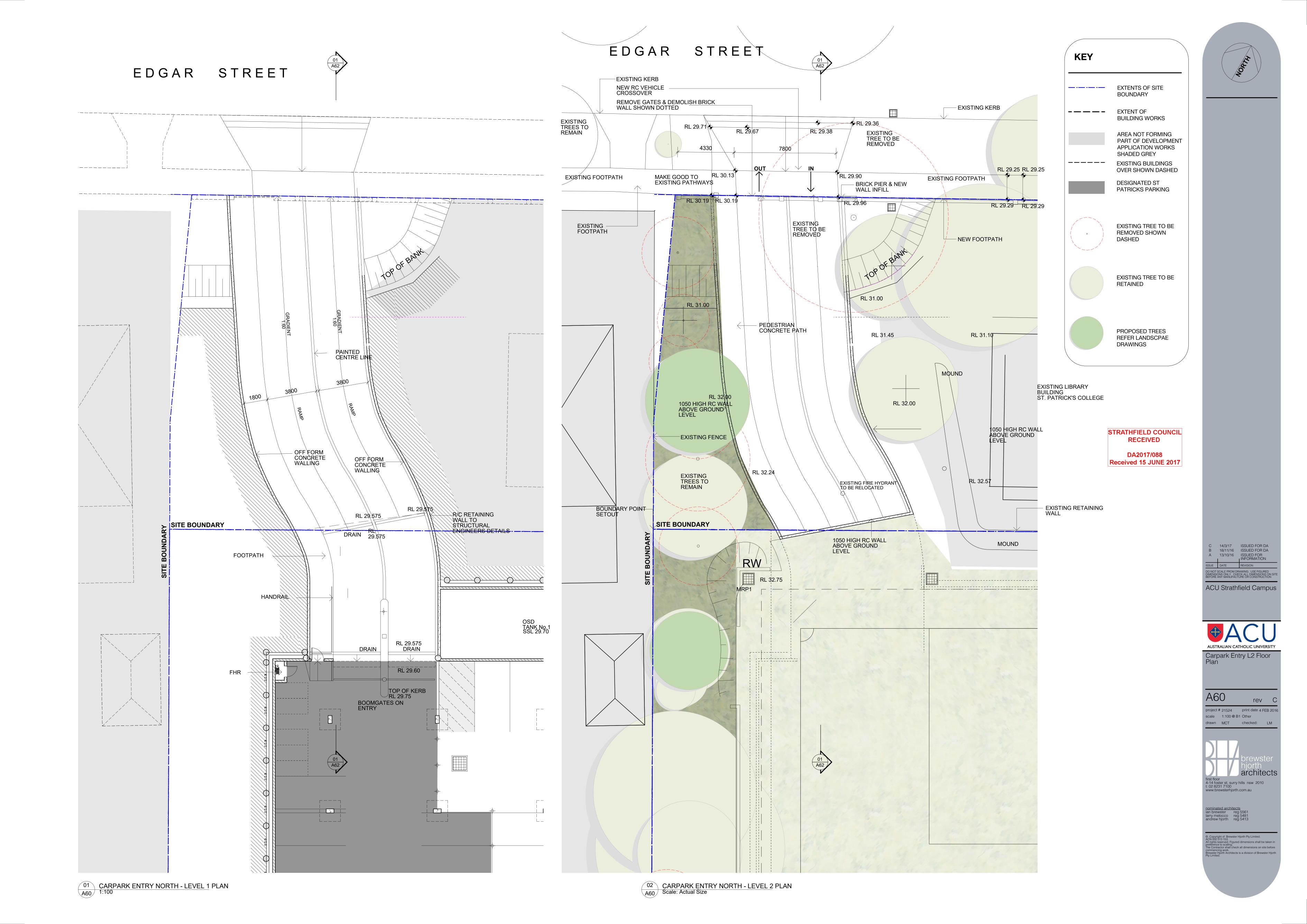
DA2017/088 Received 15 JUNE 2017

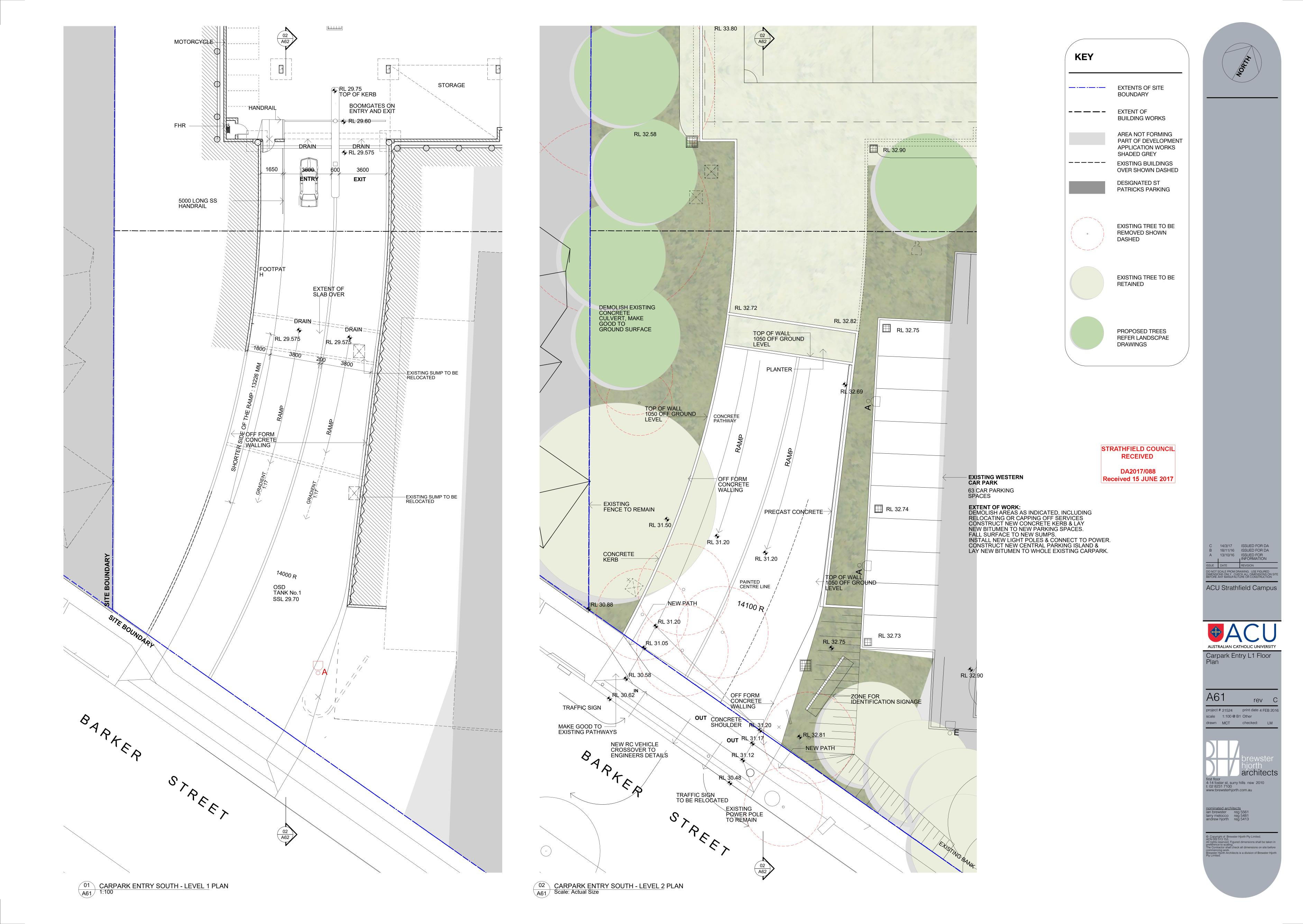


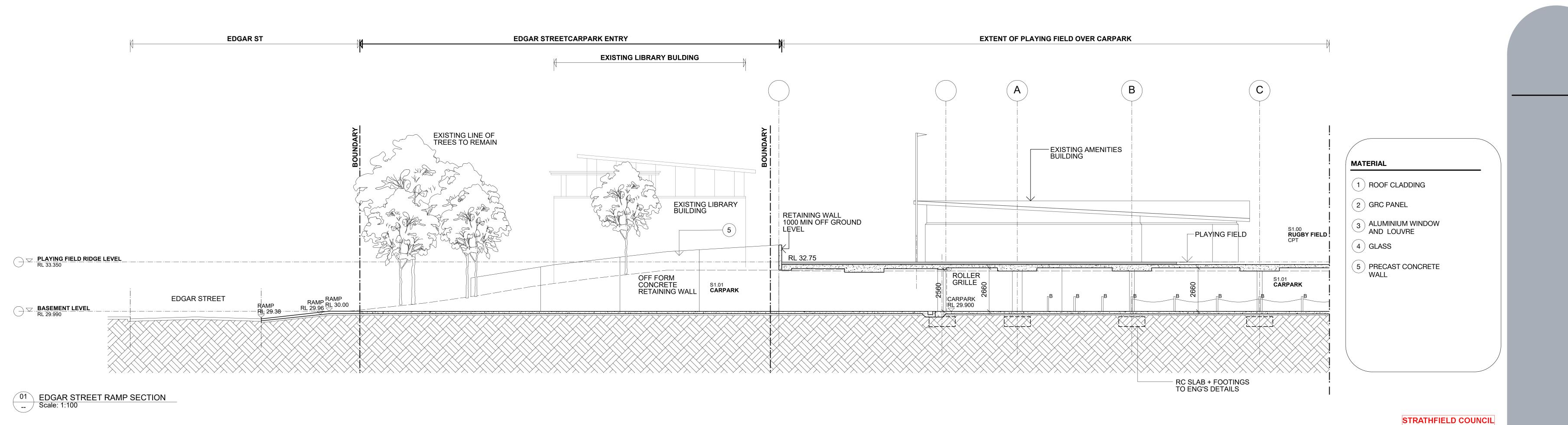




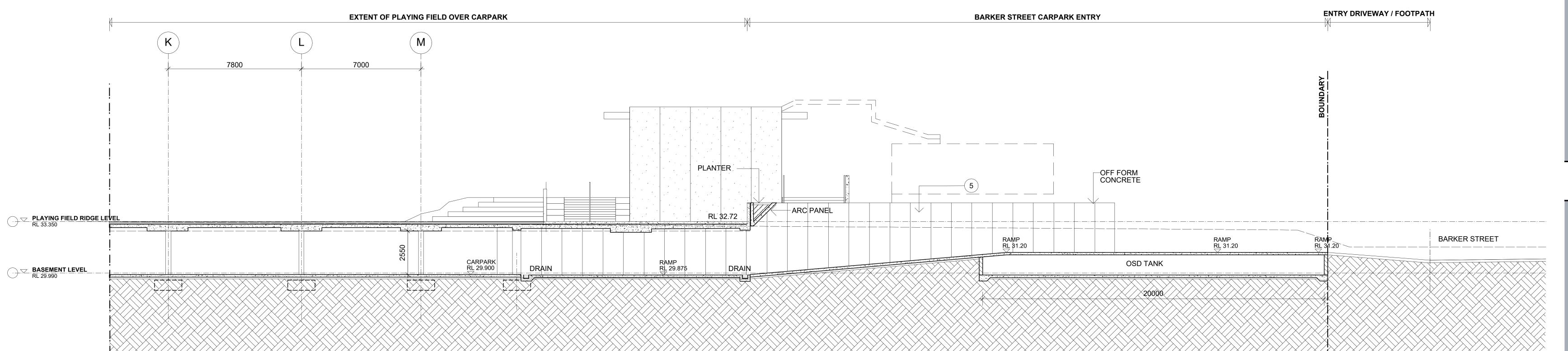








EDGAR STREET



02 BARKER STREET RAMP SECTION
-- Scale: 1:100


C 22/3/17 ISSUED FOR DA
B 14/3/17 ISSUED FOR DA
A 18/11/16 ISSUED FOR DA
ISSUE DATE REVISION

DO NOT SCALE FROM DRAWING. USE FIGURED
DIMENSIONS ONLY. CHECK ALL DIMENSIONS ON SITE
BEFORE ANY MANUFACTURE OR CONSTRUCTION

ACU Strathfield Campus
25A Barker Road,
Strathfield

**RECEIVED** 

DA2017/088 Received 15 JUNE 2017




Project # 21524 print date 3 Feb 2016 scale 1:500 @ B1 Other drawn MCT checked: LM

brewster hjorth architects

02 8231 7100 ww:brewsterhjorth.com.au

nominated architects
ian brewster reg 5561
larry melocco reg 5481
andrew hjorth reg 5413





STRATHFIELD COUNCIL RECEIVED

DA2017/088
Received 15 JUNE 2017



